
Downtown Framework Plan Overview

- 1. Franklin Road Streetscape Improvements (Public Right-of Way)
- 2. Access Management & Parking (Private Property)



Design Process






Downtown <u>"Framework Plan"</u> Overview

- This is first phase of the design process, plans are concepts and not final plans...
- We are seeking comments and input from residents, business owners, village officials and all special interest groups.
- Future phases include refined design development plans prior to engineering /construction documents.







Streetscape Improvements









Access Management & Parking Improvements



Existing Conditions

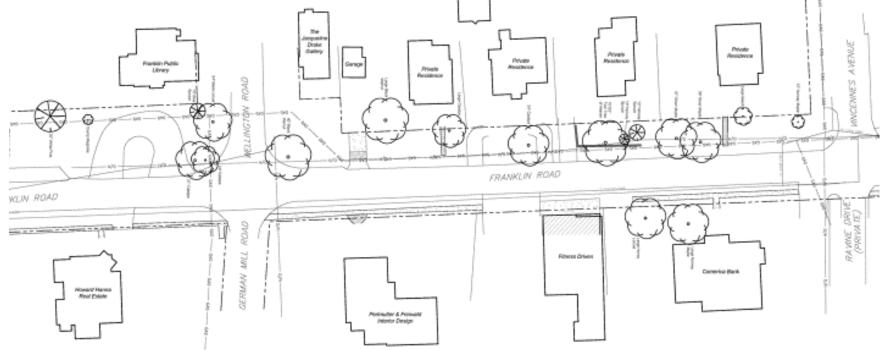


Aerial Photography





Existing Conditions / Survey





Survey



Existing Conditions










Photographic Inventory






Existing Conditions (Residences)









Photographic Inventory






Existing Conditions



Photographic Inventory



Framework Plan March 2019



"Defining community, lifestyle and place"



Relocated Pedestrian Promenade



Framework Plan January 2019



Pedestrian & Vehicular Circulation / Greening Shoulders



Key landscape & Hardscape Improvements






- Sidewalks
- Crosswalks
- Lighting

- Vehicular Signage
- Street Trees
- Seasonal Landscape

LAND



Proposed

Streetscape

Improvements






Alternative Pavements to Define Pedestrian Zone



Proposed Improvements



Framework Plan November 2018



"Defining community, lifestyle and place"

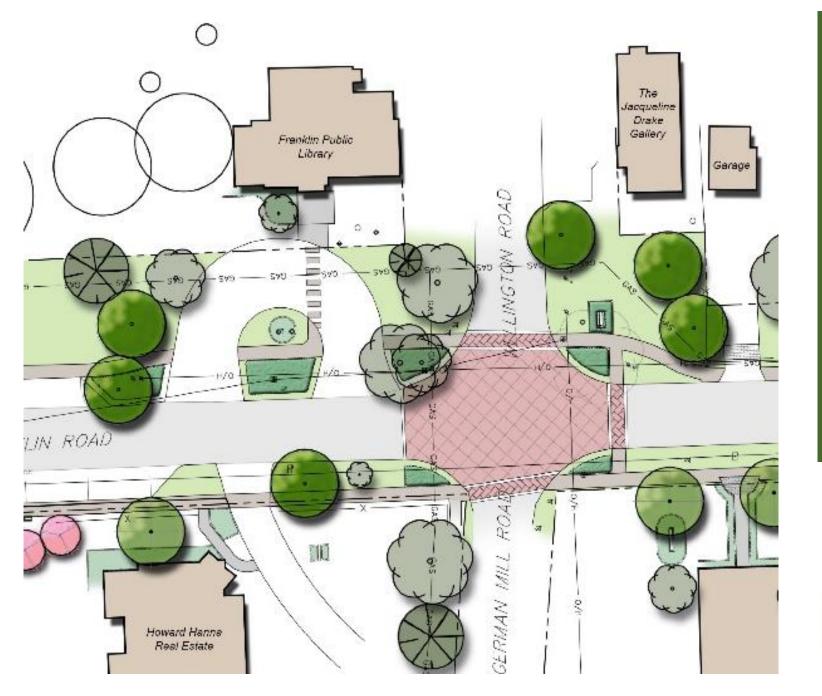
German Mill / Wellington & Franklin Roads Intersection



Proposed Improvements







Intersection & Library Enhancements




Framework Plan January 2019



Change of Pavement Material as a Traffic Calming Technique



Decorative Pavement Intersection (Wellington & German Mill)



Framework Plan





Pedestrian Sidewalk & Landscape Improvements



Proposed Improvements





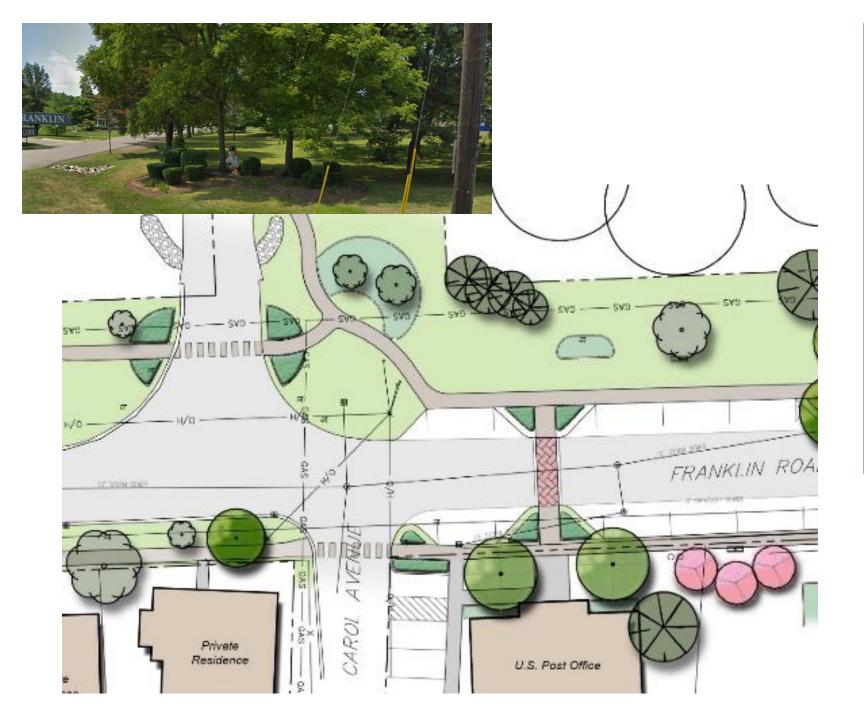


Existing Park Planting Beds



Framework Plan January 2019





Southern Civic Gateway Enhancements




Framework Plan January 2019



Paved Shoulder Walkway Option

(In front of 4 existing residential homes)



Proposed Improvements



Framework Plan November 2018



"Defining community, lifestyle and place"










Monolithic Sidewalks



Framework Plan November 2018

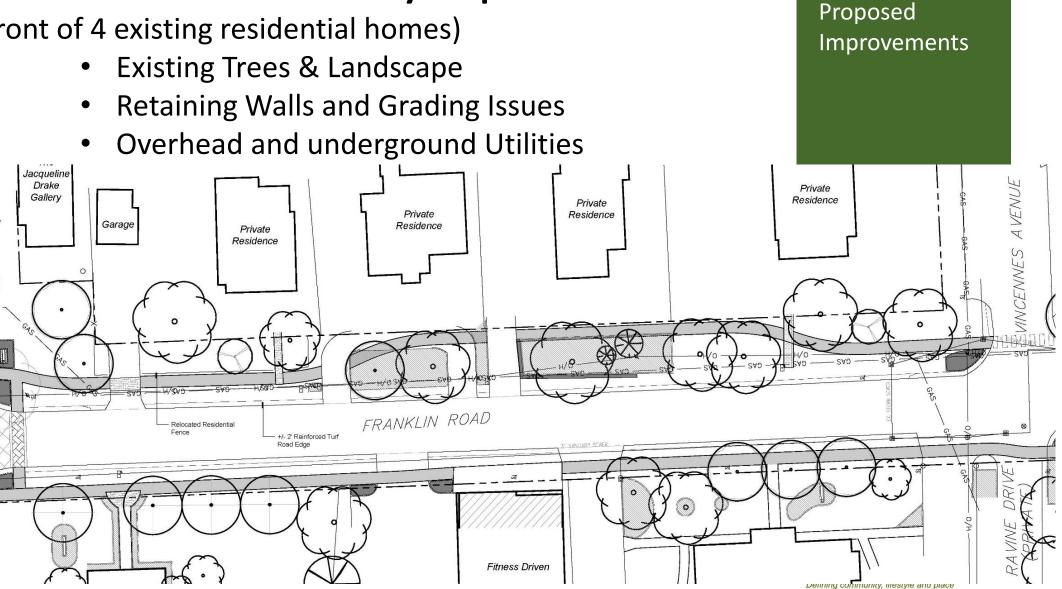


"Defining community, lifestyle and place"



Alternative Walkway Option

(In front of 4 existing residential homes)





Color Tinted w/ Texture Finish Sidewalk Pavement Material Options



Framework Plan November 2018



Salt Finish w/ Integral Color





Light Broom Finish w/ Integral Color

Sidewalk Pavement Material Options



Picture Frame w/ Broom Finish







Exposed Aggregate

Sidewalk Pavement Material Options



Framework Plan November 2018



Antique Concrete Finish

(Proprietary process to speed up weathering process)







Sidewalk Inlays (Cultural Enrichment)











Painted Crosswalks













Street Print

(Stamped Asphalt)

Franklin Road Crosswalks








Crosswalk Material Options





Clay Pavers on Concrete Base Huntington Woods







Detectable Warning Pavers








Framework Plan







Road Shoulders







Framework Plan November 2018



"Defining community, lifestyle and place"





Traffic Calming Effect & Aesthetics






No Road Shoulders / Reinforced Lawn







Retaining Walls







Framework Plan November 2018



"Defining community, lifestyle and place"



Northern Gateway Landscape



Framework Plan January 2019












Decorative Traffic Signage





Streetscape Improvements / Landscape





Framework Plan March 2019



Aesthetics:

- Provide Seasonal Interest
 - Early Spring
 - Summer
 - Fall Color
 - Winter Interest











Landscape Plantings





Franchise and Municipal Utilities

- Overhead Powerlines
- Underground Utilities









Environmental Conditions:

- Salt & Pollution Tolerance
- Soils
- Drought Tolerance (if no irrigation)



Black-eyed coneflower

Landscape Plantings

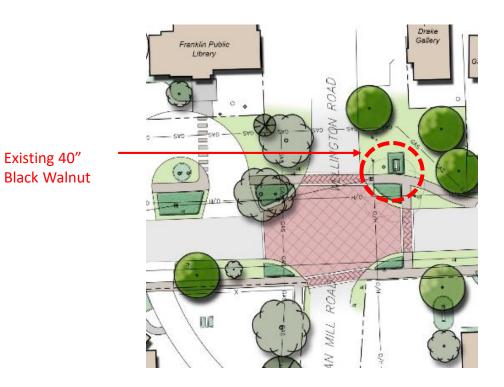




Streetscape Planting Considerations Physical / Built Environment Conditions:

• Visibility Restrictions (drive approaches & intersections)











Street Tree Canopy:

- Traffic Calming
- Shade and Energy Savings
- Wildlife Habitat, Etc.

Urban Street Trees

22 Benefits

By Dan Burden, Senior Urban Designer Glatting Jackson and Walkable Communities, Inc; August, 2006

U.S Forest Service facts and figures and new traffic safety studies detail many urban street tree benefits. Once seen as highly problematic for many reasons, street trees are proving to be a great value to people living, working, shopping, sharing, walking and motoring in and through urban places.



Landscape Plantings






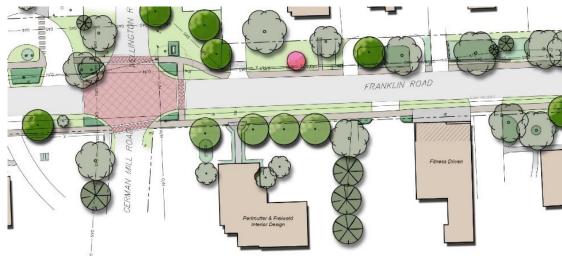


Historic Tree Canopy









Historic Tree Canopy (on private property)





Street Trees:



Horse Chestnut



Landscape Plantings





Street Trees:





Sugar & Red Maple

Landscape Plantings





Street Trees:





New Varieties of Elm Trees







Ornamental Flowering Street Trees:



Crabapple Trees



Tree Lilac



Landscape Plantings





Maintenance / Maintenance / Maintenance:

- Tree Care
- Mulching
- Weeding
- Dividing Perennials


















Lighting



Framework Plan






- Street Lamps (Intersections and Crosswalks)
- Bollard Lights
- Landscape Lighting
- Building Lights







Non-traditional Lighting Approach



Framework Plan November 2018



